

Digna Askew, PLS



## Service - Training - Support - Rentals

Trimble TSC3
Access Controller

Call us to find out how the Trimble Access can increase your productivity.



#### New TSC3 Features

8GB RAM
800 MHz Processor
640x480 VGA Display
Windows Mobile 6.5
Internal Cellular Modem
Internal 5.0mp Digital Camera
Internal Compass

With the new TSC3 Access Controller, your field crews can seamlessly synchronize their data with the office from anywhere.

# Frontier Precision offers surveyors more products and services than any other Colorado instrument dealer!

- Surveying
- Scanning
- Construction
- Mapping / GIS
- Infrastructure
- Factory Service
- Supplies
- Certified Training



## **Serving Colorado Surveyors Since 1991**

5855 E. Stapleton Dr. North A-140, Denver, CO 80216 800-652-1522 / 720-214-3500 / www.frontierprecision.com Technical Support Hotline 888-797-4774

## Professional Land Surveyors of Col orado, Inc.

AFFILIATE—NATIONAL SOCIETY OF PROFESSIONAL SURVEYORS MEMBER—COLORADO ENGINEERING COUNCIL MEMBER—WESTERN FEDERATION OF PROFESSIONAL SURVEYORS

#### OFFICERS (2011)

Roger Nel son President 2450 South Peoria Street, Aurora, Colorado 80014 O: (303) 353-3916

Micheal Bouchard Vice President 4755 Forge Road, Suite 150 . Colorado Springs, CO 80907 O: (719) 590-9194

Terry Maw Secretary/Treasurer 8055 E. Tufts Avenue, Suite 850 . Denver, CO 80237 O: (719) 590-9194

Diana E. Askew *Executive Director*PO Box 704 • Conifer, CO 80433

H: (303) 838-7577 F: (303) 838-7179

## 2011 PLSC CHAPTER ORGANIZATION

#### CENTRAL COLORADO PROFESSIONAL SURVEYORS

President: James "JJ" Rihanek

Vice President, Chris Raml;

Secretary, David Kuxhausen; Treasurer, Aaron Willis Directors: Shawn Clarke, Eldon Knoll, George Robinson, John Wilhelm, Kevin Kucharczyk, Terry Pickering, Jason Pollock,

#### NORTHERN CHAPTER - PLSC, INC.

President: Kayce Wohlman

President-elect: Laine Landau; Secretary/Treasurer, Rob Hintz Directors: Paul Bacus, Bob Edmonds, Steve Varriano, Douglas Ritter President Emeritus: Ron Perkins

#### NORTHWEST 1/4 COLORADO LAND SURVEYORS

President: Brian T. Kelly

Vice President, William Whelan; Secretary/Treasurer, Jeff Gustafson; Gordon Dowling, Immediate Past President and Director Directors: Thomas H. Effinger, Skidge Moon, Walter Magill, Lloyd Powers, Peter Epp

### SOUTHERN COLORADO PROFESSIONAL LAND SURVEYORS

President: Joe Alessi

Vice President: Steve Parker; Secretary: Bill Brooks;
Treasurer: Dan Hanten
Directors: Nether Live Jon Teesin Steve McAnally

Directors: Nathan Lira, Jon Tessin, Steve McAnally, Lyle Bissegger, Don Hulsey

#### SOUTHWESTERN CHAPTER - PLSC, INC.

President: Joshua Casselberry

Vice President, Robert L. Trudeaux; Secretary, Parker Newby Treasurer, Ed Young

#### WESTERN COLORADO LAND SURVEYORS

President: Richard Bullen

Vice President: Jonathan Kobylarz; Sec'y-Treas.: Brian Bowker Directors: Leslie Doehling, Patrick Green, Scott Thompson, Peter Krick, Mike Drissel, Tom Sylvester

#### COLORADO SPATIAL REFERENCE NETWORK President: Brian Dennis

Vice President, Eric Carson; Secretary, Jan Sterling; Treasurer, Chris Duda Directors: Larry deVries, Jack Sparks, Jon Doty, Larry Rector, Harold Schuch

## SIDE SHOTS

may Journal 2012

olume 43	Number 2
■ President's Letter	4
■ From the Editor	5
■ A Heartfelt Letter to the Membership of the PLSC	6
■ The Sawyer and Garstin Collection	8
■ Control Points — What are State Plane Coordinates	11
■ Scenes from the 2012 Rocky Mountain Summit	16
■ State Board Update	18
■ The Statute of the Month: 38-51-106(f)	20
■ Letter from the Bureau of Land Manager	ment22
■ PLSC Board of Directors Meeting Minute February 9, 2012	
■ PLSC Board of Directors Meeting Minute March 2, 2012	
■ Chapter News	27
■ Sustaining Members	30

Side Shots is the official publication of the Professional Land Surveyors of Colorado, Inc.
and is published quarterly for the betterment of the surveying profession.

Roger Nelson

Micheal Bouchard

Vice President

President

For Editorial Correspondence, contact:

John B. Guyton

Editor: Side Shots

5385 Centennial Trail, Boulder, CO 80303

303-443-7001 • jguyton@flatsurv.com

This publication is not copyrighted and articles may be reprinted with due credit.

Statements made and opinions expressed are from the contributors and do not necessarily express the official views of the Professional Land Surveyors of Colorado, Inc.

Deadlines for editorials, articles, pictures and advertising are January 1, April 1, July 1 and October 1. All material received after the current deadline will appear in the next issue of Side Shots.

We would like to invite anyone who is interested to advertise in Side Shots.

Do you have something you want to sell, trade or buy? Why not use Side Shots for your next ad? We can also reproduce business cards for advertising. Ad space reservation must be arranged with Diana Askew, PO Box 704 Conifer, CO 80433; 303-838-7577. Ad copy may be sent to: diana.askew@plsc.net before the editorial deadline (January 1, April 1, July 1 and October 1).

#### Current Advertising Rates:

Business card size or less - Member \$25.00; Non-member \$30.00 One-Half Page - Member \$115.00; Non-member \$150.00 Full Page - Member \$225.00; Non-member \$300.00 Color advertisements — add 33 percent



MICHEAL BOUCHARD VICE PRESIDENT O: (719) 590-9194 mbouchard@f-w.com

#### PROFESSIONAL LAND SURVEYORS OF COLORADO, INC.

P.O. Box 704 Conifer, CO. 80433
AFFILIATE – NATIONAL SOCIETY OF PROFESSIONAL SURVEYORS
MEMBER- WESTERN FEDERATION OF PROFESSIONAL SURVEYORS

#### OFFICERS (2011-2012)

TOM ADAMS
PAST PRESIDENT
O: (719) 546-5454
tom.adams@plsc.net

ROGER NELSON PRESIDENT O: (303) 353-3916 roger.nelson@merrick.com TERRY MAW SECRETARY/ TREASURER O: (719) 590-9194 tmaw@f-w.com DIANA E. ASKEW EXECUTIVE DIRECTOR O: (303) 838-7577 diana.askew@plsc.net

#### **DIRECTORS (2011-2014)**

TODD BEERS O: (720) 225-4646

PETER KRICK O: (970) 256-4003

WILLIAM BUNTROCK O: (303) 829-4047

PARKER NEWBY O: (970) 247-1705

BRIAN DENNIS (ex-officio) O: (719) 268-8537

BRIAN T. KELLY (ex-officio) O: (970) 879-0045

KAYCE WOHLMAN (ex-officio) O: (303) 443-3282

#### **DIRECTORS (2009-2012)**

PETER KENT O: (720) 865-3116

GARY D. GABLE O: (303) 882-0161

PATRICK GREEN O: (970) 245-4099

STAN VERMILYEA O: (303) 796-4640

#### **WFPS DELEGATES (2011-2012)**

JOHN B. GUYTON O: (303) 443-7001

MICHEAL BOUCHARD O: (719) 590-9194

#### NSPS GOVERNOR (2011-2012)

WARREN D. WARD O: (970) 725-3347 Our 2nd Annual 2012 Rocky Mountain Surveyors Summit, "Tying the World Together," was very successful, thanks to the leadership of Todd Beers, Chairman of the PLSC Education Committee and Diana Askew, PLSC Executive Director, as well as those that assisted with the conference. I also would like to recognize the support from the survey supply companies that secured booths at the conference. Feedback from attendees was very positive regarding the facilities and topics. We also received constructive feedback that will be incorporated into planning next year's summit.



The Chapter Summit meeting held on Thursday, March 1st was well attended and meaningful dialogue between PLSC chapters and the PLSC Board took place. As a result of those discussions some actionable items were defined. One of the first items identified is the necessity to improve communications between each chapter and the PLSC. I commit to keeping the chapters informed of PLSC business by including each chapter president on email notices of meetings which are open for anyone to attend. A second actionable item is to investigate availing the PLSC refresher course to all chapters via internet or some other means. We will establish a committee within the PLSC education committee to define how best to accomplish this goal and define the requirements so that next year's refresher course can be broadcast to each chapter willing to host the sessions. The third defined item was to increase involvement of our young members. A membership drive is a way to reach out to those licensees and LSI's that have not participated recently or at all with the PLSC. I will be sending out a list of all Colorado PLS's and LSI's to each chapter for this purpose. The PLSC will also continue offering free one year memberships to newly licensed surveyors and those that pass the LSI exam. The PLSC welcomes suggestions and volunteers to assist with achieving these goals so please step forward and have a hand in steering our organization.

We are experiencing troubling times with the availability of survey education in Colorado. With the experience path to survey licensure expiring in 2020, we anticipate survey education demands to increase. Therefore, it is imperative that Colorado have an avenue to achieve a minimum of an associate's degree in surveying. J.B. Guyton is leading efforts to assure that survey education is available within the front-range area.

I am pleased to announce that HB12-1210 was defeated in the Senate on Thursday, March 15, 2012. In essence, this Bill would have allowed licensed professionals from other states to practice for up to nine months in Colorado as long as their license was in good standing, they intended to move to Colorado, and they had an application in with DORA. There were other requirements, but I have summarized. The PLSC Legislative committee along with our lobbyist played an instrumental role in getting this Bill defeated. The PLSC joined forces with the Architects and Engineers opposing this Bill and testified jointly at the hearing. Learn more at <a href="http://www.leg.state.co.us/CLICS/CLICS2012A/csl.nsf/BillFoldersHouse?openFrameset">http://www.leg.state.co.us/CLICS/CLICS2012A/csl.nsf/BillFoldersHouse?openFrameset</a>.

<u>Inttp://www.leg.state.co.us/CLICS/CLICS2012A/csi.nst/BillFoldersHouse?openFrameset</u> This was a great win for our profession!

continued on page 5

### FROM THE EDITOR



It was a real pleasure to meet so many old and new friends and colleagues at the Rocky Mountain Surveyors Summit in March at the Arvada Center. The multi-day

event included excellent course offerings, worthwhile meetings, valuable networking sessions, a large collection of exhibitors, and unusually good food and refreshments too. I am told that attendance was better than expected, much higher than a year ago, and many non-members of the PLSC were participating. After so many slow years in a row for surveying and PLSC membership, this is a very positive sign indeed.

I had the honor and pleasure of facilitating the Chapter Summit meeting on March 1st, with 32 attendees representing an excellent cross section of members from across Colorado. The ideas, the areas of complaints, and the plans for moving forward were excellent. The minutes of

that meeting can be found on plsc.net, as well as the report of the Western Federation of Professional Surveyors meeting in Tempe, AZ by Mike Bouchard; both are well worth reading.

There is at least one academic institution in the metro area that is expressing an interest in exploring the possibility of establishing a new associates-level program in surveying. But such things require time and patience. It is a personal goal of mine to help solve the problem of the diminution of educational opportunities at institutions such as Westwood. It is much too early to disclose details or declare any real success, but the interest seems to be there. I will keep you, our Side Shots readers, informed of any progress on this issue that is of such importance to the future of surveying in Colorado.

I am pleased to include several photos from the Surveyors Summit and Chapter Summit on the cover and inside this issue. Be sure to look for yourself, or people you know. If you missed the event this year, be

sure to keep it in mind for 2013.

This issue also includes an interesting presentation about document and maps preservation at Miramont Castle in Manitou Springs by Joe Alessi, a Statute of the Month article by Earl Henderson, and the latest installment of the always-popular Control Points by Warren Andrews. The DORA state board update includes the news that Angie Kinnaird Linn is retiring later this year. She has been a very reliable source of DORA news for some time, and her particular talents will be greatly missed.

Finally, this issue also includes a resignation letter from Diana Askew, the PLSC Executive Director and a personal friend for many years. She has done an extraordinary job for us for a long time. I wish nothing but the very best for Di in her future endeavors.

JB Guyton, Editor, Side Shots

# This Month on WWW.PLSC.NET

In the online version, click on the title below to download the documents.

- Minutes of the Chapter Summit Meeting, March 1, 2012
- Board of Directors Meeting Report, Western Federation of Professional Surveyors (WFPS), Tempe, AZ, January 21, 2012

#### President's Letter from page 4 \_

It is with sadness that I have accepted the resignation of Diana Askew, PLSC Executive Director, tendered on March 21, 2012. Diana has provided committed service as the executive director to the PLSC since 2009 and will be greatly missed. Please join me in thanking Diana for her service to the PLSC.

The PLSC will have begun the search for a replacement by the time of this publication. I will provide the results of this search to each PLSC chapter president for distribution amongst our membership. This is a critical time for the PLSC to forward our vision and mission we will select the most qualified replacement respecting the established budget.

Hoping that your summer is filled with great survey projects!

Sincerely, Roger D. Nelson, PLS, CFedS

#### A HEARTFELT LETTER TO THE MEMBERSHIP OF THE PLSC

#### To my extended family, the Membership of the PLSC:



I am writing this letter today with a sad heart. I have resigned as the Executive Director of the PLSC with a three month notice as of March 22, 2012. I wanted an opportunity to thank you for your support and warm friendship over the years. I've come to an impasse regarding my ability

to keep up with the demands of the position. It isn't strictly an economic matter for me, although that is, in all honesty one of the factors I had to take into consideration

If you will bear with me here I'll do my best to explain in more detail why I have made this painful decision. Upon reflection of my quality of life over the last few years, I have found that my life has become completely involved in my work. My entire sense of professionalism is based on my desire to complete each task and chore I am assigned to the best of my ability. When Art passed, we all felt a great loss. Art was Mr. PLSC and he had managed to take care of all of our needs with great acumen and efficiency. I had initially taken on the Secretary-Treasurer role to help fill the void. Then, a year later, I assumed the duties of the Executive Director together with my role as Secretary-Treasurer. As many of you know, I have a background in Information Technology (IT) having recently completed a BS degree program in 2007 in IT with a minor in database management. I am also one of only two Executive Directors of a land surveying association who is also a PLS. It seemed to be a perfect fit for my background to manage the business of the PLSC. However, I had some pretty important shoes to walk in.

As most of you are aware, the number of hours I am compensated is limited due to the funds that are available for my contracted Executive Director Role. I require other revenue sources in order to provide income; because of the increased demands of my role as Executive Director, I was not able to accept a traditional full time job. I began offering more than I could do in the limited number of hours I had available for the position. This then became an expectation. Then that expectation became a requirement. Before I knew it, more tasks were added because one more thing could not possibly take that much more time. I only recently began to say "no" more often.

Even though I am no longer a voting member of the Board of Directors my responsibilities to the membership have not changed. As a result of my need for reasonable income and my need for quality of life, I have had to make the decision to cull some of my responsibilities. I have multiple sources of income, so I made my decision based on the fact that the tasks and chores necessary to fulfill the requirements of the Board of Directors and my role as Executive Director demand much more of my time than I am compensated for.

Many things have changed over the years since Art passed, but the most important thing has not changed. The PLSC is all about the members because without them there would be no PLSC. As members you deserve the best anyone has to offer and that is what has continued to drive me day by day. I will; however, miss my daily correspondence with the members of the PLSC, my extended family.

Sincerely, Di Askew, PLS

February 27, 2012

To the Board of Directors Professional Land Surveyrs of Colorado, Inc.

What a great surprise and honor it is to be selected as Surveyor of the Year! I am sitting here on the right hand side of the USA, nearly 1,800 miles away, unable to thank you in person.

Forty three years ago, I was hitch-hiking on the side of the road, entertaining some curious cows with my harmonica, and hoping I wouldn't be too late for the job opening at the Routt National Forest. Surveyor. That should keep me busy for the summer....

Being singled out this way by my friends and peers is humbling and "un-toppable." I am sure that I owe most of my gratitude to a great group of dedicated (but sneaky) friends in WCLS, each of whom is more deserving of this distinction than I will ever be. The Board has treated me much more generously than those bovine music critics did so long ago.

Thanks very much,

Puh w. I & Messon

Richard Mason 10 Pennmarie Road Augusta, Maine



Start at the tripod and never look back.

## TRIMBLE S6 Robotic Total Station

Back and forth." Easily two of the most hated words for any surveyor. Except perhaps "again".

Trimble® VISION™ technology brings new efficiency to the Trimble S6 by removing trips back to the tripod. Now you can to see everything the instrument sees from your controller.

- Save time and effort by reducing set ups.
- Use your controller to remotely aim, acquire, and capture the measurements to reflectorless surfaces - at more than twice the distance you're used to.
- Video streaming with point overlays confirms your task list and still imaging provides you visual verification for all data before leaving the site.

Trimble VISION is the latest in a long line of innovations designed to make surveying more efficient, in the field, in the office, and wherever the next opportunity takes you. Find out more at trimble.com/trimbleS6Vision





© 2012, Trimble Navigation Limited. All rights reserved. Trimble and the Globe & Triangle logo is a trademark of Trimble Navigation Limited, registered in the United States and in other countries.

Trimble Access is a trademark of Trimble Navigation Limited. All other trademarks are the property of their respective names. SUR-206

FOR MORE
INFORMATION
CALL YOUR
TRIMBLE DEALER

Frontier Precision Denver, CO 800-652-1522 Vectors Inc Denver, CO 303-283-0343

## The Sawyer and Garstin Collection

By Joseph Alessi, PLS President, Southern Chapter, PLSC



The Miramont Castle is located in Manitou Springs which is a tourist resort lying west of the City of Colorado Springs. Manitou Springs was originally known for its mineral water springs utilized by Native Americans as a sacred location.

The Castle property has an unusual history of ownership. The first deed was recorded in 1862 to Colonel John Chivington, who was the commander at the Sand Creek Massacre in 1894. He owned it from 1862-1867. General William Palmer, founder of Colorado Springs, and his associates owned it from 1871-1882. In 1882, it was sold to the City of Manitou Springs. In 1892, Father Jean Baptiste Francolon took ownership of the vacant property.

Jean Baptiste Francolon, attended Ecole Polytechique, an exclusive French engineering school. He was preparing to follow his father's footsteps as an engineer with family members prominent in both military and judicial societies. Jean Baptiste felt his duty was to the church. He entered a four year study in the seminary at St. Sulpice, Paris, France. After a short time in Rome he was recruited to Santa Fe, New Mexico, where he was ordained as a Catholic priest. In 1892, he was assigned to Manitou Springs.

During 1895, Father Francolon began construction of the Miramont Castle. He served as his own architect and employed local construction contractors. He lived in the Castle as his home until 1900 when he moved back to France. The Sisters of Mercy purchased the Castle and turned it into the Montcalme Sanitarium where they treated tuberculosis until it was sold in 1946.

Between 1946 and 1975, the property changed hands eleven times. This 30-year period is known as the Apartment Era. By 1971 the Castle was in such bad repair that it was placed on the condemnation list.

The Manitou Springs Historical Society purchased the property in 1976 for \$60,000.

With a combination of donations from founding members and a grant, the Castle has slowly been restored one room at a time. It is now known as the Miramont Castle Museum, which houses over 15,000 artifacts.

In the year 2000, a pickup truck driven by Frank Imhoff delivered a collection of maps and historic documents to the Museum.

The Collection was from Sawyer and Garstin (late 1800's to early 1900's), Civil and Mining Engineers, U.S. Mineral Surveyors,



Irrigation Engineering, Blueprint and Drafting Departments, based in the Hagerman Building, Colorado Springs. The collection consists of rolled maps, files, and envelopes that sat in boxes on the floor of the museum garage. The importance of this collection was only realized when Nolte Engineers came looking for historic maps during the downtown revitalization project.

I, Joseph Alessi PLS, also in need of historic maps, visited the Miramont Castle Museum. I was performing a land survey for the City of Manitou Springs for public parking and right of ways along Ruxton Avenue. The Land Survey was to accommodate the parking needs for the Incline Hiking Trail and the Iron Chateau.

For several years as a board member of the Southern Chapter of the Professional Land Surveyors of Colorado, I have expressed an interest in the preservation of historic maps and documents. The Sawyer and Garstin collection had been of great interest to me.

Due to my interest in the preservation of the collection, I was asked to be on the Board of Directors of the Miramont Castle Museum with the purpose of assisting with the collection.

In May 2010, the museum hosted a fundraiser pres-

entation of the collection. The guests attending included members of the Southern Chapter of the Professional Land Surveyors of Colorado, members of the Teller County Planning staff, members of the City of Colorado Springs Engineering Department, BLM employees, members of title companies, and various historians and other interested parties. The guest speaker was Charles M. Tucker, a well-known consultant in railroad services including engineering and land surveying. He has served as a Railroad Surveying Educational Instructor in many seminars. He is also devoted to the preservation of historic maps and documents with the Colorado Railroad Museum. Mr. Tucker presented the methods of categorization and archiving materials for filing and storage. He also discussed the type of storage facilities needed.

This was the first time the public had seen this fascinating collection that is comprised of numerous historic maps, over 100 field books, transcripts of GLO field notes, abstracts, and associates ledgers that include letters, receipts, payroll, client contracts, lot surveys, and land purchases. There is also correspondence with entrepreneurs: Spencer Penrose, General Palmer, M.A. Ledley, Jerome Wheeler and other business influences of the time.

Since the initial fundraiser the museum has purchased computers, PastPerfect categorizing software, and archival sleeves and folders. Also Business Furniture Systems of Colorado Springs donated metal flat drawer map file cabinets, and a large conference room table. The Southern Chapter of the Professional Land Surveyors of Colorado has provided a cash donation.





## Your deadlines are deadlines







Custom orders your way ... when you need them.

When your name is on it, our name is behind it.

Berntsen delivers.

The professional's choice in survey products • www.berntsen.com • 877.686.8561

The museum has dedicated a large room for the mapping project and installed a new floor. As money permits, additional improvements are planned. Since the fundraiser, the field books were sorted along with the development of a filing system, the maps were flattened and stored in flat map drawers, and the abstract files were placed in archival sleeves and organized into archival folders and filed.

In fall 2011, the museum employed a full time registrar and a part time curator devoted to accessioning the Sawyer and Garstin collection.

The museum registrar is compiling data for a Federal grant to assist in creating a professional, museum quality facility and the purchase of archival supplies. Such funding, in addition to private donations, will allow for this unique, priceless collection to be digitized and available to the public for free research. The process of map identification has yet to be accomplished, although volunteers with Colorado Springs Engineering, a retired employee of the Assessor's Office along with the museum registrar and curator are in the process of developing the scope of work to accomplish this task.

## Goals for the Preservation of Historic Maps and Documents.

Numerous maps, files and documents exist throughout Colorado in various locations that are of

interest to the professional land surveyor and to the future of the profession. To preserve historic maps and documents, an organized effort to locate these sources would be preferred. The land surveying professionals can be instrumental in requesting of local government agencies, museums, title companies, ditch companies, utility companies and other sources the location of historic maps and documents before they are lost, misfiled or destroyed. It would be beneficial to develop a list of documents and map sources, their location, a contact person, address, phone number and email address, along with any access restrictions. We also encourage retired land surveyors to make their historic maps and documents available to the profession. This information can be made available on the PLSC web page. The Professional Land Surveyors of Colorado can be innovative in the development of the preservation and collection of historic maps and documents.

On May 15, 2012, there will be a meeting of the Southern Chapter of the PLSC at the Miramont Castle Museum, at 6:30 P.M. This informal membership meeting will include the viewing of a limited number of maps and documents. Any chapter members, nonmembers, title company officials or historians are invited to attend. Donations would be appreciated. Please RSVP Joseph Alessi at (719) 540-8832 or jalessi@alessi3a.com. ■



## What are State Plane Coordinates?

By Warren Andrews, PLS

In the preceding Control Points article there was some confusion between two of the map projections. In the picture or diagram was shown a cone slipped over a sphere and labeled an Albers Projection. In the text it was called a Lambert Projection.

Johann Heinrich Lambert (1728-1777), a Swiss-German mathematician and scientist, developed his projection in 1772. Dr. Heinrich C. Albers of Germany invented his projection in 1805. Professor Porter McDonnell compares the two:

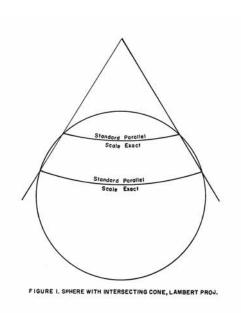
On the conical equidistant with two standard parallels, the meridians were standard lines. The Albers projection was described as a variation in which the scale factor along each meridian varied from 1.000 so as to be compensatory with respect to the east-west scale factor. The Lambert conformal conic is a variation in which the scale factor along each meridian varies so as to be equal to the east-west scale factor. This condition makes the standard parallels slightly closer together than [in the straight conic or the Albers.]

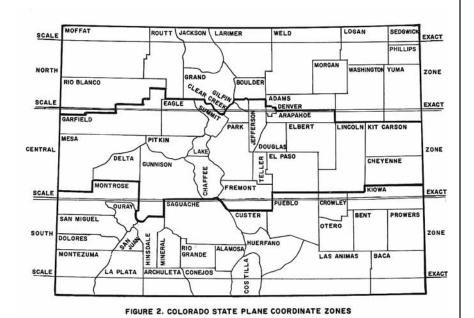
Now back to the state plane coordinates. The basic concept of the state plane coordinate system is taking the rounded surface of the earth, using plane surveying methods, and showing it as flat on a map. The purpose is to make the entire State of Colorado consistent as a whole unit for ordinary surveyors. It is very useful

on a county-wide basis to all persons concerned with land use. It is fundamental to a geographic information system (GIS). To emphasize, the state plane coordinate system is for the entire state, is for showing land as a flat plane, and is for relating any point on that plane to any other point by coordinate geometry in surveying. This is the map maker's and surveyor's solution of the problem of relative position. The three geometric or state plane coordinates of any point are x (an east-west position), y (a north-south position), and z (an elevation).

There are many different ways of showing and computing the curved surface of the earth (such as Lambert or Mercator or Universal Transverse Mercator). In Colorado by state law (Statute No. 38-52-101 through 106) the projection used is officially called the "Lambert Conformal Conic Projection."

What the conic projection is and how it is done is shown in Fig. 1 as if you had a round orange and cut a piece of peel off with a tin cone. Then you cut a lengthwise section of peel and nail it on a board. To keep the distortion within certain limits the State of Colorado uses North, Central, and South Zones as if you used three different tin cones to cut three different pieces of orange peel off the orange. Because of county boundaries the north and south edges of the Central Zone follow the county lines and are so defined in state statute 38-52-101(4). This is shown on Fig. 2. The double lines of exact scale show the overlap of one





minute of latitude between the South and Central Zones and two minutes of latitude between the Central and North Zones.

One other thing that shows up in using state plane coordinates is that, except for one north-south line in Colorado which is called the "central meridian" and is 105 degrees 30 minutes west of Greenwich (approximately the boundary between Blackhawk and Central City), north isn't north anymore. What this means is that the commonly accepted direction of north as being where the axis of rotation of the earth points (called true north by the old time surveyors as differing from magnetic north) is not the same as grid north in the state plane coordinate system. This is illustrated in Fig. 3.

The problem again is the curved orange peel on the flat board. The north lines on the curved surface bend (even though they are at right angles to the lines of latitude), the north lines on a flat surface don't bend and are all parallel to each other. The difference between the true north or geographic north direction and the grid north direction is called the *map angle*, designated by the Greek letter theta ( $\theta$ ), which can be accurately measured and calculated. This is also shown on Fig. 3 at points A and B. Note that west of the central meridian the theta angle is minus or counterclockwise from the geographic to the grid north. East of the central meridian the theta angle is plus or clockwise from the geographic north to the grid north.

The final thing that should be known about state plane coordinates involves distance or length. Just as slope distance on a hillside is always reduced to horizontal distance by a surveyor, so also in state plane coordinates horizontal distance on the ground is reduced to horizontal distance at sea level for a common standard for surveying. This is illustrated in Fig. 4. For example, one mile of 5280.00 feet on the continental divide at 14,000 feet elevation is only 5276.46 feet at sea level where the radius of the earth averages 3960 miles.

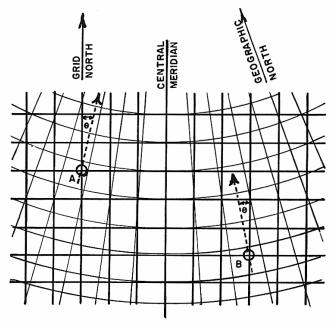


FIGURE 3. THE STATE PLANE COORDINATE GRID OVERLAID ON THE GEOGRAPHIC GRID

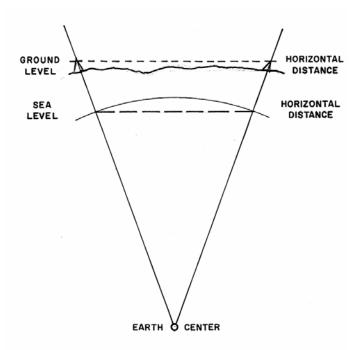


FIGURE 4. GROUND DISTANCE VS SEA LEVEL DISTANCE





### Wagner Equipment Co. is now your service solution for Trimble surveying equipment.

With the most experienced service department in the region, we have the resources to fulfill our commitment to total customer satisfaction. Wagner repair services the complete line of Trimble surveying solutions.

- GPS field surveying systems
- GPS infrastructure solutions
- Robotic and servo-driven total stations
- Digital levels
- Trimble Data Controllers





call: 1-866-903-2335

Your authorized dealer for Machine Control Solutions www.wagnerequipment.com

2012 Online Membership starts on 12/15/2011	Last Name	PLS or LSI Number and State	Primary City	Primary Email address	Secondary City	Secondary E-Mail address		Volunteer to participate in PLSC Standing Committees  (choose one or more) Publications Survey Monuments and Records Standards	Education and Seminars  Legislative Liaison  Membership  Nominations and Elections  PLSC, Inc  Diana Askew, Executive Director P O Box 704  Conifer, CO 80433 303-838-7577  The opportunity for 2012 membership ends July 1.	Payments by Credit Card are only available through the Online Membership application at www.PLSC.net
Checks only for snail mail applications	Middle Name	Primary Phone	Primary Suite or Apt No	Primary ZIP/Postal Code	Secondary Suite or Apt No	Secondary ZIP/Postal Code	PLSC, Inc 2012 Membership Application	Default = No  Yes No Yes No Yes No Yes No Yes No	Choose ONE Included Chapter  CCPS - Included  CSRN - Included  NCPLSC - Included  NW1/4CLS - Included  SCPLS - Included  WCLS - Included  WCLS - Included  WCLS - Additional  CSRN - Additional  NCPLSC - Additional  SCPLS - Additional  SCPLS - Additional  SCPLS - Additional  SCPLS - Additional	WCLS - Additional
Please Complete the Entire Application	First Name	Company	Primary AddressWH	Primary State	Secondary AddressWH	Secondary State		Questions  Newsletters and announcements via email? Print Primary Email in PDF/Printed Roster? Print Primary Contact info in Online Roster? Print Primary Email in Online Roster?	PLSC Membership Level Sustaining \$230 Voting \$110 Associate \$75 Student \$30 Retired \$60 PLSC Membership Dues include ONE Chapter Membership Level Additional Chapters (\$20 ea) Total Enclosed	Membership Card? YesNo





#### Field to Finish Classes Coming This Summer

for more information contact

Kelly Marrill Local: (303) 427-2231 Toll Free: (877) 569-9050 kelly.marrill@cad-1.com

#### Autodesk<sup>\*</sup>

Gold Partner

Architecture, Engineering & Construction Authorized Training Center Authorized Certification Center

12130 Pennsylvania St. Suite 101 - Thornton, CO 80241 Phone - (303) 427-2231 - Toll-free - (877) 569-9040

## **UNDERGROUND UTILITY LOCATING**



**Diversified Underground** is a Denver Based DBE-certified Company providing Subsurface Utility Engineering (SUE), Utility Locating, Hydro Vacuum Excavation throughout Colorado and the surrounding states.



## SUBSURFACE UTILITY ENGINEERING (SUE)

Diversified Underground combines utility locating, hydro vacuum excavating and data research / management to produce an accurate map depiction of existing underground utilities.

#### **UTILITY LOCATING**

Diversified Underground offers complete utility locating services for the identification and marking of privately and publicly owned underground utilities.



Phone: (303) 636-9999 • Fax: (303) 671-8728 • www.diversifiedunderground.com

## Scenes from the 2012 Rocky Mountain



Alan Blair and Todd Beers



Bryan Baker of Frontier Precision and Earl Henderson



Gaby Neunzert and Dennis Mouland



Dave DiFulvio and Harold Baldwin










David Newcomer, Diana Askew, Pam Fromhertz, Bill Stone and Loyal Olson



Jeff Jones, Dave Wilson, Jess Kuntz, Jason Hanahoe, Reese McKay, Kurt Ernstberger and others

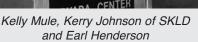
## Surveyors Summit and Chapter Summit














Harold Baldwin and JB Guyton









Brian Dennis, Roger Nelson and JB Guyton

## **State Board Update**

#### By Angie Kinnaird Linn, Program Director, State Board of Licensure for Architects, Professional Engineers, and Professional Land Surveyors

Happy spring to all of you. Probably like you, I am ready for it! As the weather warms up, I hope that your business is beginning to heat up right along with the improvements in the economy.

## Update on the Sunset Process for the AES Board

As mentioned in the last *Side Shots*, the Department of Regulatory Agencies' ("DORA") analyst reviewing the AES program, Bryan Jameson, is actively gathering data, views, and information. He will be in this research phase until early June 2012. If there is any aspect of the laws, rules, or Board activities or operations you want to provide input on, now is the time to contact Mr. Jameson. You may reach him at bryan.jameson@dora.state.co.us or 303-894-7833. The more feedback that he has, the more thorough his evaluation will be.

The analysis is performed according to criteria set out in state law by DORA's Office of Policy, Research and Regulatory Reform. Sunset criteria and other information (including the ability to submit sunset review comments online) can be found at www.dora.state.co.us/opr.

Mr. Jameson will write his analysis and recommendations in the summer of 2012. The sunset report will be published on October 15, 2012 and submitted to the General Assembly. Hearings will be conducted in the Legislature during the 2013 Session to determine if changes should be made to the statutes.

#### **Survey Quorum Opinions**

At the January 13, 2012 meeting of the Survey Quorum, there were several requests. The following is a recap of the requests and the Quorum's responses. For reference to past opinions from the Quorum or the AES Board on the subject of Land Surveying, check out the Surveyors Q & A page on the AES website at www.dora.state.co.us/aes/surveyorsQA.

## 1. Offsets to Property Pins that are in Public Right of Way

Mike Greer, PLS and Board Member, requested a Survey Quorum discussion about crosses or tags/nails in a sidewalk and offsets to property pins that are not points but are offsets to the actual corner for reference purposes in subdivisions. The Survey Quorum reviewed the information currently on the Q&A section of the website regarding removal of monuments prior to construction as discussed at the July 9, 2011 meeting. It was the consensus of the Survey Quorum to issue the following opinion:

There have been some recent inquiries to the Sur-

vey Quorum about land survey plats that contain a statement that monuments are to be set at a later date due to imminent construction that would destroy the monuments, snow presently on the ground, etc.

There is no provision in Colorado's statutes or the Board Rules that allow the setting of monuments at a later date. Thus, a statement on a land survey plat of setting monuments in the future is unacceptable. § 38-51-106 (1)(f), C.R.S., requires a description of all monuments either found or set on a land survey plat. All monuments shown set shall be in the ground by the time the surveyor seals and signs the land survey plat.

This brings up the concern of setting monuments within projects where construction activity may remove them shortly after being set. Looking at § 18-4-508(2), C.R.S., it is a class 2 misdemeanor for anyone to remove a control corner. "Any person who knowingly removes or knowingly causes to be removed any public land survey monument, as defined by section 38-53-103 (18), C.R.S., or control corner, as defined in section 38-53-103 (6), C.R.S., or a restoration of any such monument or who knowingly removes or knowingly causes to be removed any bearing tree knowing such is a bearing tree or other accessory, as defined by section 38-53-103 (1), C.R.S., even if said person has title to the land on which said monument or accessory is located, commits a class 2 misdemeanor unless, prior to such removal, said person has caused a Colorado professional land surveyor to establish at least two witness corners or reference marks for each such monument or accessory removed and has filed or caused to be filed a monument record pursuant to article 53 of title 38, C.R.S." This means any construction activity that removes control corners is illegal. But the statute has a provision in it to allow removal of the corner and be in compliance with the law by having a professional land surveyor reference the monument for later replacement before it is disturbed by construction.

Lack of knowledge that these laws exist is most likely the reason monuments are removed. It is imperative that the land surveyor make those aware that there is a law that prohibits removal of control corners and since the statute has assigned the task to the land surveyor to preserve them, assist those to comply with the law.

Additional information on this can be found under the Surveyor's Q & A website page referencing the Board Meeting Date January 14, 2001, Tabled Request for Board Opinion – Removal of Monuments Prior to Construction.

The members requested the opinion, after final approval, be sent to contractor associations, all Colorado county building departments and road/bridge

departments. They also requested this information be published in the next PLSC *Side Shots* quarterly update.

Note: This information has been sent via email to all those on the Colorado Chapter of the American Public Works Association list.

## 2. Monumentation Requirements and ALTA Surveys

Roger Kelley, PLS, requested an opinion concerning monumentation requirements and ALTA surveys. His question was whether monuments were required to be set or not. It was the consensus of the Survey Quorum to respond to Mr. Kelley with the following:

This issue is addressed in Board Rule 6.12 which requires that monuments be set when performing ALTAs, even if removed during construction. All parties, including the contractor should be made aware of Section 18-4-508, C.R.S.

#### 3. Obliteration of Range Line Tie Crosses on Denver Wastewater Management Division of Public Works

Earl Henderson, PLS and Board Member, brought to the Survey Quorum a request for opinion from Mr. Michael Dlin, PLS, and his inquiry about the requirement for replacement of obliterated monuments after curb & gutter maintenance by the Wastewater Management Division of Denver Public Works in his neighborhood in 2009. It was the consensus of the Survey Quorum to respond to Mr. Dlin with the same opinion as in the Offset to Property Pins request for opinion above. The members requested the opinion, after final approval, be sent to Denver's Division of Public Works.

## **HUD Requirements Regarding ALTA/ACSM Standards**

Concerns were brought to the Survey Quorum's attention recently by another state board regarding requirements by HUD as to what is required on the ALTA survey and what cannot be shown. It appears that HUD is requiring its own certification on the face of the survey with no exceptions. The Survey Quorum requested that this information as well as the quote below be provided in this forum to be helpful to licensees. This is only a partial quote from an article, "Developments and Questions Regarding the New 2011 ALTA/ACSM Standards" in *The American Surveyor* by Gary Kent, LS. Full reference to the article should be made for further information and questions, not to the Board.

"Under the 2011 Standards, the only certification allowed on the face of an ALTA/ACSM Land Title Survey is that specified in Section 7, except as may be required by law or regulation (see Section 3.B. of the 2011 Standards). Some state surveying boards, for example, require that specific wording be included in certifications in their states.

The certification in Section 7 is a 'short-form'

certificate that simply states that the survey was conducted in accordance with the 2011 Standards and including the listed Table A items.

For those clients or lenders who absolutely require an additional or alternate certification, it is permissible for the surveyor to negotiate such, but *it must be placed on a separate sheet of paper* (e.g. company letterhead) and cross-referenced to the Survey. Alternatively, the surveyor *could* put it on the face of the plat/map, but if that is done, *it cannot be identified as an ALTA/ACSM Land Title Survey.*"

#### **Land Surveying Brokers**

There are a number of companies that broker land surveying services across the country and there are Colorado Professional Land Surveyors who have worked with them. The brokers obtain the client, determine the scope of services, and then contract with licensed Professional Land Surveyors to perform the work. This is the practice of land surveying and requires a Colorado Professional Land Surveyor in responsible charge to perform the work.

If you choose to work with a broker, it is your responsibility to make sure that a Colorado licensed Professional Land Surveyor is in responsible charge, has client contact, determines the scope of work, and makes the appropriate decisions accorded to the professional.

We have received complaints about these kinds of companies and after investigation we usually find that indeed they do have a Colorado licensee in charge. In some cases, where the broker is offering to provide services in Colorado but there is no Colorado licensee associated with the company, we have successfully negotiated a modification of the website to clarify this.

Let us know if you have any questions or concerns about any of these topics at aes@dora.state.co.us.

And there is one last piece of information that I want to provide to you at this time. I will be leaving my position as Program Director on November 30th to transition to life after working for the State. At this stage, it's pretty hard to say or write the word "retirement," since that will be the least of what I plan to do!

You're getting the word early because the recruitment for my replacement will begin in a couple of months – probably June – so that we have time for training before I leave. There may be interest from the professional ranks, and technical knowledge is always helpful, so if you know someone who'd like to step into my "shoes," please pass this along. It is not for the weak-hearted but there is never a dull moment!

I look forward to advising you on the progress of this change and many other Board developments in the next couple of *Side Shots*' columns before it's time to say goodbye. ■

## The Statute of the Month: 38-51-106(f)

by Earl F. Henderson, PLS

Every land surveyor in Colorado should be familiar with Colorado State Statute 38-51-106 in its entirety. This is the famous 10 items that need to be on your Land Survey Plats (LSPs). Some of you can even spout them off by heart. I prefer a checklist, but hey, that's just me. But let's take a closer, more intimate look at 38-51-106(f) which reads:

A description of all monuments, both found and set, that mark the boundaries of the property and of all control monuments used in conducting the survey. If any such boundary monument or control monument marks the location of a lost or obliterated public land survey monument that was restored as a part of the survey on which the plat is based, the professional land surveyor shall briefly describe the evidence and the procedure used for such restoration. If any such boundary monument or control monument marks the location of a quarter section corner or sixteenth section corner that was established as a part of the survey, the professional land surveyor shall briefly describe the evidence and procedure used for such establishment, unless the corner location was established by the mathematical procedure as outlined in section 38-51-103. (Emphasis added)

There are a few aspects to this statute that we need to have analyzed and know. But just so we're all on the same page, 38-51-103 is the statute that stipulates that subdividing a section will be done by the current BLM manual methodology along with some other stuff not pertinent to this discussion.

I would be willing to bet that those of us who have the magic 10 list committed to memory only have the first sentence of this one in mind. And let's face it, describing the monuments you've found and set is easy. But the meat of this statute is in the remainder. I'm going to take the remainder in the reverse order that it was written.

So, backing up from the mention of 38-51-103, the last sentence of 38-51-106(f) states the surveyor *shall* describe both the evidence and procedure used to *establish* the corners in question unless he used the BLM manual methodology. But wait a minute. The vast majority of the surveying we do these days is retracement surveying wherein we are not *establishing* anything. We are retracing the surveys that *established* the original corners. So unless you are performing an original subdivision of an aliquot part, this sentence doesn't apply to what you're doing. If a farmer has contracted me to subdivide his land, the NE 1/4 of Section 15 for instance, into aliquot parts, then I can accomplish this task using the appropriate BLM manual methods and

not have to explain myself on the face of the plat. I can set the 1/16th corner monuments and the dimensions should easily demonstrate to any other land surveyor that I split the distances along the appropriate lines and intersected the others. I can still describe my methods if I want to, but I don't have to. But that kind of survey doesn't happen very often anymore.

More often than not, in fact the vast majority of the time, we are performing retracement surveys where the aliquot parts have already been subdivided by some previous method and the corners previously established. In those cases the last sentence of 38-51-106(f) doesn't apply and we are no longer exempted, no matter what our methodology, from explaining "the evidence and the procedure used" to restore the corner locations and set the monuments. In fact, in the previous example of the NE 1/4 of Section 15, this applies to the survey of the perimeter of the property while the last sentence of 38-51-106(f) applies to the subdivision of the 1/4 section. It may initially seem confusing but it's not really. When you're retracing anything and in the process restoring PLSS monuments, you need to explain yourself on the face of the plat. When you're performing an original subdivision of PLSS aliquot parts, you can do so by BLM methodology without re-explaining the process as the BLM has already done in the manual.

You may think that's all there is to it, but you'd be wrong. Because restoration of lost or obliterated PLSS corners shouldn't be done by the proportionate methods except as a last resort. The 2009 BLM manual states in many places that retracement surveys should rely on evidence over proportioning, not to mention the courts having made the same ruling many, many, many times. As I've said in the past, using proportionate methods is the equivalent of saying you've given up and can't find any other means of restoring the corner to its original location. I don't like being called a quitter so I am very selective about using proportionate methods. Therefore, if you're following the law and using the priority of evidence (1-Lines marked in the field, 2-Natural Monuments, 3-Artificial Monuments, 4-Adjoiners/Bounds, 5-Courses, 6-Distances, 7-Areas.), you must explain what that evidence is and the procedure you used to restore that corner on the face of the plat. And furthermore, you can't use proportionate methods (#5 & #6) until you've exhausted all the previous evidence possibilities.

Let's review a little.

1. The only time you can proportion a PLSS corner monument and not describe the evidence and procedure you used is when performing an original subdivision of an aliquot part of a section using BLM manual methodology.

2. If you're performing a retracement survey and restore PLSS corner monuments, you must describe the evidence and procedure you used.
3. If you restore a PLSS corner monument during a retracement survey by use of some evidence you must describe that evidence and the procedure you used from that evidence to restore the corner.
4. If you restore a PLSS corner monument during a retracement survey by proportionate methods you not only must describe the method you used but you must also state that there was absolutely no evidence available to restore that corner by some other means since proportionate methods are only of a last resort variety.

Most of the plats I see that show the restoration of a PLSS corner monument have no explanation on them at all. I would venture to guess that most surveyors in Colorado think that if they're following the methodology of the BLM manual they don't have to explain themselves, but they'd be wrong in any retracement situation. Of course I'm in the camp that believes it's pretty near impossible these days to not find any evidence whatsoever, which precludes me from using proportionate methods the vast majority of the time, but that's an argument for another issue.

But let me ask you a rhetorical question, since you can't answer me anyway. Why not explain your evidence and procedure in every case? I have found that by doing this on a regular basis it forces me to review my thought process thoroughly. In so doing I have learned a lot more than if I didn't do it and have become a much better Professional Land Surveyor (in my own eyes of course) and continue to learn more each time. After all, retracement surveying is more about the law than the measuring and dimensions and there's no end to what you can learn about the law. 38-51-106(f) applies to PLSS corner monuments only, but I have found that since I started developing what I call a Surveyor's Narrative for each boundary I survey, that I explain my boundary decisions as fully as possible regardless of if the corners are marked by PLSS corner monuments or not. The clients love the explanation. I'm a better and more thorough land surveyor. And I have had fewer "disagreements" with other surveyors related to gaps or overlaps or boundary line locations because they can see clearly what I was thinking. If they're going to disagree with me they then have to have a very good reason, to which I try to always be open. I try, anyway.

Have fun out there. ■





### United States Department of the Interior

#### BUREAU OF LAND MANAGEMENT



Colorado State Office 2850 Youngfield Street Lakewood, Colorado 80215-7093 www.blm.gov/co

CO-956 9655.2

April 2, 2012

Mr. John B. Guyton, Editor Side Shots 3825 Iris Ave. Boulder, Colorado 80301

Dear Mr. Guyton:

This letter is to inform you of official BLM cadastral surveys in Colorado that have been accepted from November 18, 2011, through March 12, 2012. These surveys were filed in the Public Room, Bureau of Land Management, Colorado State Office, 2850 Youngfield Street, Lakewood, Colorado, 80215.

The accepted original surveys, resurveys, supplemental plats or remonumentations are listed below by township, range, meridian, group number, type, approval date and number of plats.

<b>Township</b>	Range	<u>Meridian</u>	Group #	<b>Type</b>	Approved	<b>Plats</b>
T. 50 N.	R. 07 E.	NMPM	1536	Plat & Notes	11/18/11	1
T. 15 S.	R. 71 W.	Sixth	750, 1550	Plat & Notes	12/02/11	1
T. 12 S.	R. 90 W.	Sixth	1581	Suppl. Plat	3/12/12	1
T. 13 S.	R. 90 W.	Sixth	1581	Supp. Plat	3/12/12	1

As other surveys are completed, I will advise you of their acceptance. You may circulate this letter among the membership of the Professional Land Surveyors of Colorado.

Randy Bloom

Sincerely yours

Chief Cadastral Surveyor for Colorado

## **PLSC Board of Directors Meeting Minutes**

February 09, 2012 4:00 p.m.: Conference Call

\* Call to Order: 4:05 PM

\* Recognition of PLSC Board Members and Officers:

#### Present:

Officers: Roger Nelson, Mike Bouchard, Diana Askew Board: Bill Buntrock, Peter Kent, Peter Krick, Stan

Vermilyea, Parker Newby,

Exofficio: Kayce Wohlman, JJ Rhineck, Brian Dennis

Non-voting: J.B. Guyton

Absent: Terry Maw, Todd Beers, Patrick Green, Gary

Gable

Meeting was called to order at 4:08 PM - A Quorum was present.

· Welcome of Guests

Additions, deletions and modifications to agenda:

 Vermilyea – Add nomination of awards – agenda approved with addition.

#### Agenda:

- 1. Approval of minutes from previous meeting with the following change: Krick was shown as absent at last meeting but attended. Bouchard (M) Wohlman (S) Passed (no nays).
- 2: Executive Director Duties, UPS Program Management: Newby will contact UPS Program Manager
- 3: Volunteer to get post cards sent to newly licensed surveyors. Bouchard will obtain address and mail postcards.
- 4: PLSC Scholarship procedure/committee Chaired by Tom Sylvester. Information for Committee forthcoming.
- 5: Bob Stollard's House (Update?). Askew contacted Dave P. Dave will petition the court.
- 6: 2012 Budget Tracking Terry Maw & Diana Askew. Current overruns at \$5,400 review after conference.
  - 7: 2013 Sunset Review Process Alan Blair

7A: Lobbyist – Secured Peg Ackerman to monitor legislation at \$1,200 level.

7B: Sample Affidavit of Correction Approval for posting to web page. Ed B to add language and then Terry will upload to website. Buntrock (M) Wohlman (S) – Passed (no nays)

7C: Response to proposed practice act, majority of Board to include discipline in company name. PLSC BOD supports this measure. Wohlman (M) Parker (S) – Passes with 1 nay (Bouchard)

8: GISCI Position. Tabled – waiting for NSPS Statement.

9: Status of research pertaining to Warren Andrew's letter regarding donation for memorial for past PLSC Presidents – Forwarded research to Warren Andrews and awaiting response. Tabled – waiting for additional information from Warren Andrews.

10: PLSC Website - Updates, Protocol, etc. – Brian Dennis. Committee just starting – more information forthcoming.

11: 2012 Surveyor's Summit Status – Todd Beers (signed contract with Arvada Center); Gable, Green, Nelson and Guyton to man registration booth on Thursdav.

12: Nominations. Send nominations for BOD vote – vote to be completed By Feb 14, 2012.

13: PLSC 2012 Main Goals (3 Primary Measureable Goals): Financial Growth and Stability, Chapters, Public Involvement

14: Reports. All reports (if any) tabled.

Next Meeting Date and Location: March 21st, 2012, 4:00 to 5:30 PM, Merrick conference room.

Being no further business, Vermilyea (M) Wohlman (S) to Adjourn.

Adjourned at 5:58 PM. ■

Respectfully Submitted Terry R. Maw Secretary PLSC

## **PLSC Board of Directors Meeting Minutes**

March 2, 2012 5:30 p.m. Arvada Center

Roger Nelson opened the meeting:

Roger thanked all the directors and others who put the 2nd annual Rocky Mountain Surveyors Summit together and gave a special thanks to Diana Askew and Todd Beers.

J.B. Guyton was recognized and thanked for all his work in producing *Side Shots* on a quarterly basis and maintaining it as a high quality professional publication.

A new business issue was presented that deals with the railroad in southern Colorado. The issue of requiring a railroad owner to monument the railroad right-of-way before removing the rails was discussed. The rails as a monument for all adjoining properties is important to maintain and we do not have anything in place to assure the perpetuation of the right-of-way.

Roger thanked J.B. Guyton for being our representative to the Western Federation of Professional Surveyors and acting as a facilitator at the Summit Meeting held on March 1. Roger also thanked Warren Ward for being our representative to the National Society of Professional Surveyors.

Kayce Wohlman was recognized for all her work on the GIS of the Rockies and Mike Greer was thanked for taking care of the hats and shirts with the PLSC logo.

As special thanks and plaque was presented to Lisa Isom for hosting the PLSC Library in her office. She encouraged surveyors to stop by and see the collection. The next item of business was elections for next

year. Roger asked members to step up and participate in the organization by running for office. This is your organization and needs your support and involvement.

Roger pointed out what the organization has done for the members this last year, and where we are headed.

- a) Scholarship committee formed to increase use of the funds available for scholarships;
- b) A plaque for past presidents to be recognized for their service;
- c) The PLSC web site has been redesigned and a committee formed to keep it updated;
- d) The board and Legislative committee is reviewing the Sunset Review items and responding to DORA with opinions on issues;
- e) A suggested surveyor's affidavit of correction has been developed and placed on the website for use;
- f) The 2011/2012 Refresher course is in progress and a potential for web cam coverage on the western slope is in the works;
- g) Our next board meeting on March 21, 2012 will discuss the Summit and see where we can improve for next year;
- h) We need to have a membership drive this next year and bring it to a local chapter level to increase membership:
- i) We will define 3 main goals for the year and strive to achieve them:

Financial Stability

Improve PLSC communication with chapters Increase public involvement

Awards were presented along with plaques to the following:

- 1) Lisa Isom For supporting and maintaining the PLSC Library
  - 2) J. B. Guyton West Fed Delegate
  - 3) Dave DiFulvio West Fed Delegate
- 4) Diana Askew Special thanks for all she does for PLSC and the Board
- 5) Rob Snodgrass Distinguished Service award for supporting PLSC
- 6) Dennis Shellhorn Distinguished Service award for service to WCLS
- 7) Todd Beers Distinguished Service award for service to PLSC
- 8) John Kobylarz Citizen Surveyor for outstanding work in the profession.
- 9) Rick Mason Surveyor of the Year for all his professional contributions over the years.

Roger thanked Stan Vermilyea for all his work in putting the Awards together.

With no further business the meeting was adjourned at 6:30. P.M. ■

#### PLSC Treasurer's Report General Funds - As of 3/16/2012

(Includes unrealized gains)
As of 3/16/2012

Account	12/31/2011 Balance	1/31/2012 Balance	2/29/2012 Balance	3/16/2012 Balance
Bank Accounts				
C PLSC Inc	6,694.35	21,329.57	35,890.36	110,621.33
MC PLSC Inc	20,485.48	22,792.02	80,541.12	5,542.50
S PLSC Inc	30,319.89	30,325.04	30,329.86	30,329.86
TOTAL Bank Accounts	57,499.72	74,446.63	146,761.34	146,493.69
OVERALL TOTAL	57,499.72	74,446.63	146,761.34	146,493.69

#### PLSC Treasurer's Report Scholarship Funds - As of 3/16/2012

(Includes unrealized gains)
As of 3/16/2012

Account	12/31/2011 Balance	1/31/2012 Balance	2/29/2012 Balance	3/16/2012 Balance
Bank Accounts				
C PLSC Scholarship Fund Inc	2,085.62	1,985.62	1,885.62	1,894.62
S PLSC Scholarship Fund	49,819.91	49,928.39	50,036.34	50,136.34
TOTAL Bank Accounts	51,905.53	51,914.01	51,921.96	52,030.96
Investment Accounts				
ICA	27,527.16	27,527.16	29,638.90	30,701.37
Investment at Merrill Lynch Investments	22,494.45	22,494.45	25,362.65	26,259.85
WMIF	25,786.64	25,786.64	27,678.19	28,807.59
TOTAL Investment Accounts	75,808.25	75,808.25	82,679.74	85,768.81
OVERALL TOTAL	127,713.78	127,722.26	134,601.70	137,799.77

## NAIOP Colorado **PRESENTS**







Wednesday, May 2, 2012

Hyatt Regency Denver, Convention Center





The Challenge: Redevelopment of Mile High Greyhound Park

Don't miss THE Real Estate EVENT OF THE YEAR!




Visit www.naiop-colorado.org/RockyMountainRealEstateChallenge for Ticket Information

## **Complete Photogrammetric Services MAP WORKS**

Contact: Ralph Vomaske, Certified Photogrammetist, ASPRS 7625 W. 5th Ave. #203E · Lakewood, CO 80226

Phone: 303-445-1856

E-mail: mapworks@qwestoffice.net



CEU's and PDH's are available

SWCPLSC Presents:

## Four Corners Survey Seminar

Friday • June 15, 2012 • 8 a.m.-5 p.m. Saturday • June 16, 2012 • 8 a.m.-5 p.m.

Registration at 7:15 a.m. both days

#### Topics:

Writing Legal Descriptions, Boundary Law, Railroad Right-of-Ways, "Pincushion" Corners, GPS Procedures—Field to Finish, Colorado and New Mexico State Statutes

#### Speakers:

Jeff Lucas, David Pehr, Pamela Fromhertz, Robert Greene, Charlie Tucker, Gary Gable

#### Location:

Vallecito Room, Fort Lewis College, Durango, CO

For more information and to register please visit www.plsc.net

Contact information: Josh Casselberry 970-749-8537



Digital Terrain Models
Digital Elevation Models
Orthometric Photos



Topographic Mapping
3-D As-Builts
Contour Maps

## State-of-the-art LiDAR & Digital Imaging

#### High Accuracy LiDAR

Maximum rate of 200,000 KHz which translates to a point cloud as high as 150 points/m<sup>2</sup>.

#### High Definition Digital Images

Our Leica 39 megapixel RCD 105 Digital Camera produces images at two inches per pixel or higher.

#### • Real-time Decision-making

Our field & flight crews are staffed with Professional Engineers & Land Surveyors who truly understand data collection in real-time.

#### • Reliable Topographic Mapping

The helicopter flies at low altitudes and is capable of providing elevations at two-tenths of a foot or less.



## C H A P T E R N E W S

#### **CCPS**

The Summit is over and so is the first quarter of 2012. CCPS would like to thank the Officers and Directors that served the last couple of years: Vice-President Earl Henderson, PLS; Secretary Norm Simonson, PLS; Directors Rob Snodgrass, PLS, Randy Zerr, PLS, PE and Jim Beatty, PLS.

Please let the new Board know that you appreciate the work that they do when you see them at the next meeting they are:

President: James (LI)

President: James (JJ) Rihanek, PLS; Vice President: Chris Raml, PLS; Secretary: David Kuxhausen, PLS; Treasurer: Aaron Willis, PLS

Directors: Eldon Knoll, PLS; Kevin Kucharczyk, PLS; Director: Terry Pickering. LSI; Director: Jason Pollock, PLS; Director: George Robinson, PLS; Director: John Wilhelm, PLS CFedS; Shawn Clarke, PLS

Our next General Meeting is scheduled for April 26th at the Double Tree Hotel, at Iliff and I-225 in Aurora. The speaker is Wayne Lorenz, PE talking about Ancient Roman Aqueduct Bridges. You don't have to be a CCPS member to hear this exciting topic or just come for the food and to meet with friends. Cash bar starts at 6:00 PM, dinner starts at 6:30 PM. I hope to see a lot of people there.

James (JJ) Rihanek, PLS

CCPS President

#### **CSRN**

It is that time of year again! The Colorado Spatial Reference Network (CSRN) is hosting its annual GPS Day event on May 12th at the Utah Park in Aurora, Colorado from 10am-2pm. This is a free event with food and GPS activities.

This is a great event designed for adults and youth interested in learning about GPS, land surveying and GIS. This event is part of the CSRN's goals for outreach and education. We will have land surveyors and GIS professionals ready and excited to meet with you and discuss the various applications of GPS in our professions. Who better to learn from about a profession and their application of GPS than from the professionals who use it regularly? In addition, we will have

some of Colorado's top Trimble. Leica and Topcon pros available to discuss various methods and applications of GPS with equipment on hand. This includes Frontier Precision, Vectors, Hixon Manufacturing, Compass Tools and Rocky Mountain Lasers. These companies have partnered with the CSRN for this event to assist in the education and outreach effort in regard to GPS. We are already suggesting attendance at around 200 versus the 120 attendees we had at last year's event. The Boy Scouts and Girl Scouts are excited to see what we do differently this year. They had a lot of fun and learned a lot about GPS last year and we are excited to see them too!

We will be sending more information soon about the details and activities for the event. There is a "Save the Date" flyer in this issue of Side Shots. Pass this along to everyone you know who has an interest in GPS, land surveying or GIS. We look forward to seeing you there!

The CSRN participated in this year's 2nd annual Rocky Mountain Summit. We hosted a 4-hour session with speakers from the survey and GIS professions focusing on Surveyor to GIS work flow. It was a success. We had good attendance for our tracks and most responded with good feedback and seemed to enjoy the topics and speakers. We look forward to continuing this effort for outreach and education with the PLSC.

The CSRN website is now up to date thanks to Eric Carson, CSRN VP, for his monumental efforts to accomplish this task. Visit our website and see the events and activities we are working on.

We are currently in the process of changing our chapter by-laws, allowing non-surveyors to be Board members to appeal to a broader base for membership. This will also give the survey profession some insight into other non-survey profession applications of GPS. This further expands our outreach goals to permit a more encompassing chapter focused towards GPS and real time networks. This will be complete by end of April 2012.

Brian Dennis, PLS CSRN President

#### NC-PLSC

The Northern Chapter is now selling 2012 booklets. For those of you who haven't received yours send a check for \$20 and we'll get a copy mailed to you, c/o Northern Chapter, PO BOX 674, Loveland, CO 80539-0674. This booklet has undergone many revisions since last year and has even had DORA's review for content and edits. DORA is very excited about this effort and is happy to see that it's available for statewide distribution. Northern Chapter members should expect their copy for free in the mail in the next month. Paul Bacus has been spearheading this endeavor and the surveying community benefits from his laborious efforts. Join me in thanking Paul for his time and passion for our industry.

Another success story circles around a records preservation issue that existed in Larimer County. Old maps that were incredibly beneficial for any surveyor were subject to being lost. These maps include Exemption Plats, Boundary Line Adjustments and other pertinent surveys. Laine Landau brought this matter to the County and after about a year of persistence managed to resolve this problem. These older records are now scanned and available by the Clerk and Recorder's Office to anyone. Laine's efforts paid off and surveyors have her to thank!

The last official meeting before our Chapter's summer hiatus will be May 2nd. Join us as for dinner, a presentation and conversation as we wrap up this year. Stay tuned for a summer picnic. Our Chapter intends on having a baseline check where we surveyors can check our equipment to ensure the accuracy and precision of our equipment. Details will come via email.

Kayce D. Wohlman, PLS Northern Chapter President

#### **NW 1/4 CLS**

As some of the final snows of the season are melting away at the middle and higher elevations, many of us in the surveying profession throughout out great state should be increasingly concerned about a lurking danger for this 2012 Field Season. And that is wildfire danger.

# It's GPS Day

## Saturday – May 12, 2012 ~ SAVE THE DATE! Utah Park ~ Aurora, Colorado

Join Us! Join the CSRN for our 2<sup>nd</sup> Annual GPS Day

Events. There will be opportunities to learn about GPS and GIS (and what they stand for) as well as Land Surveying, Geocaching, Geodesy and how these things impact us in

our daily life.

Who should Kids and their parents, Students, Boy attend? Scouts. Girl Scouts. Smart Phone Users.

Scouts, Girl Scouts, Smart Phone Users, Outdoor enthusiasts, GIS and GPS Users of

any kind.

Possible Activities to include: Handheld GPS Navigation Course, Letterboxing (Girl Scout Brownies Badge), Geocaching (Girl Scout Juniors Badge),

Hands on activities with GPS and Land Surveying Equipment and much more.

Rember that this is a FREE event for all!





Our Website: www.csrn.us Email: Info@csrn.us

Primary Contact:

**Brian Dennis, President** 

Note: Publications, News, Press, Vendors, etc.

**Secondary Contact:** 

Eric D. Carson, Vice-President

Note: Girl Scout contact.

**Event Location Coordinator: Jan Sterling, Secretary** 

Note: Event location, facilities and Boy Scout

contact.

Please contact us if you are interested in being a volenteer, sponsor or donating to the event.

## **Event Details**

Date:

Saturday - May 12, 2012

Time:

10:00 A.M - 2:00 P.M.

Location:

Utah Park 1800 South Peoria Street Aurora, Colorado 80012

Sponsors:

CSRN – Colorado Spatial Reference Network Vectors Inc., Frontier Precision Inc., Hixon Manufacturing and Supply, and Compass Tools

## C H A P T E R N E W S

Snowpack in NW Colorado is just around 50% of average and statewide snowpack averages of 60-75% are common. This means that without substantial summer rains, the State will almost certainly be in a drought situation and the combustibility of the brush and dead pines will pose an ongoing threat

Many of us in the west slope work in remote areas almost daily, where cell phones may not work and access into and out of job sites may be difficult. Therefore, some caution and good common sense may help prevent a disaster. Here are some suggestions:

1) The fire bans are in effect for a reason. Don't think you are different!

- 2) Plan your way into and out of the job site, with hopefully an alternative exit strategy. I was working on a County Road a number of years back and a dry lightning strike started a wildfire before my eyes. Within minutes, the winds had whipped it into an exploding inferno. Fortunately, I was able to exit the area in the other direction. There was no cell phone coverage. The next cell phone area was over five miles away, where I was able to call 911.
- 3) Be alert for signs of recent smoke. Your senses of smell and sight could save your life!
- 4) Be especially cautious as thunderheads appear. They could result in dry lightning, or enough of a deluge to make your four wheel drive road impassable, yet still set off a fire.
- 5) Forget about smoking outside a vehicle. Don't even think about it.
- 6) Make sure someone in your office or family knows specifically where you are going every day so in the event of a wildfire and you become trapped, they know where to look for you.
- 7) If you do spot a new wildfire, report it as soon as reasonably possible. Wildfire firefighting efforts will be spread thin this coming season and stopping a fire early is often much easier than after it generates its own destiny. Wildfires can literally become their own mini weather system, i.e. inferno.

So, until the State of Colorado has a major change in its weather

patterns for a period of time, some good common sense and forethought may help prevent the possibility of a tragic situation. Take care out there!

> Brian T. Kelly President, NW 1/4

#### **SCPLS**

Our elections were held at the beginning of the year and the results are as follows:

Mark Johannes did not seek reelection and Joe Alessi was elected as President of the Chapter. Steve Parker's term as Director was up and he was elected to the Vice-President position. Nathan Lira and Jon Tessin were reelected to Director positions. Don Hulsey was elected to the Director position vacated by Steve Parker. Congratulations, Don!

Mark Johannes Immediate Past-President, SCPLS

#### SWC-PLSC

The SWC-PLSC had their latest meeting on February 28th at Goff World Headquarters. Todd Johnston of CDOT gave a presentation on a recent CDOT resurvey. We are continuing the discussion of a CORS station in the SW region. Parker Newby informed us of upcoming scholarship committee meetings and how we can be involved. We would like to hold the next regular chapter meeting at a different venue (other than Durango) to help benefit some of our hard to reach members. The SWC-PLSC Four Corners Seminar is coming up June 15 and 16, 2012. Check the plsc.net website and the ad in this issue for more information.

> Joshua Casselberry, PLS President, SWC/PLSC

#### **WCLS**

Our last chapter meeting was on March 14, 2012 (16 members attended), 6:30 till 7:45

Dinner: 6:00 – 6:30 (Thanks Peter Krick).

Spring Seminar date set: May 18, 2012; Speaker: Jim Beckwith; full day seminar includes: A PRAC-TITIONER'S GUIDE TO RESEARCH AND PRESENTATION OF ROAD CLAIMS and SURVEY- OR'S PROFESSIONAL LIABILITY. The cost will be \$150 for early registrants and \$200 for late registrants (after May 7th).

Recognized members for PLSC awards: Rick Mason (Surveyor of the Year); Dennis Shelhorn (Distinguished Service Award); Jon Kobylarz (Citizen Surveyor of the Year)

PLSC Meeting: (Pat Green)
Awards for members, Scholarship
Committee set up, web site has
changed – use site and give feedback, continuing education has
stopped, membership needs to go
up. Three goals: (1) Financial stability, (2) Improve communication with
chapters, (3) Public involvement.

Mesa County Surveyor (Pat Green): Nothing major, checking subdivision plats, updated website, call if you have questions.

City of Grand Junction Surveyor (Peter Krick) thanked Pat Green for cooperation with City/County issues, House Bill 12-1210, original township info. on railroads/streets.

PLSC Scholarship Committee (Tom Sylvester): More consistent approach for scholarships, funds are separate from main PLSC funds. How do we reach out to get more applicants?

TrigStar (Tom Sylvester): Contacted Central High School for participation.

Discussions: House Bill 12-1210. Chapter voted to oppose this bill and send info. to PLSC for vote tomorrow.

How to get more members: Committee created to look into issue.

Future surveyors: look into getting Boy/Girl Scouts exposed to surveying for the future.

Introduced Dan Ginther, Western Slope Cadastral Surveyor for BLM. Dave donated three BLM manuals. One was given as a door prize at meeting; won by Mark Britvec. The other manuals will be given away at the spring seminar. Talked about giving a presentation on GCDB at a future meeting.

Richard Bullen, PLS President, WCLS

### S U S T A I N I N G M E M B E R S

#### ACCURATE CORE DRILLING, INC. 15550 Hwy. 86 Kiowa, CO 80117

Kiowa, CO 80117 303-898-4385

#### ASSURANCE RISK MANAGERS

2851 S. Parker Road Suite 760 Aurora, CO 80014 303-454-9562

#### BERNTSEN INTERNATIONAL, INC.

P.O. Box 8670 Madison, WI 0 608-249-8549

#### CAD-1

12130 N. Pennsylvania Street Thornton, CO 80241 303-427-2231

#### **CARLSON SOFTWARE**

12161 W. Layton Avenue Morrison, CO 80465 303-482-1836

#### COMPLIANCE SOLUTIONS

3980 Quebec Street 2nd Floor Denver, CO 80207 303-307-9220

#### COMM-TECH

5398 Manhattan Circle Boulder, CO 80303 303-530-4976

#### DAVID EVANS AND ASSOCIATES, INC

1331 17th Avenue Suite 900 Denver, CO 80202 720-946-0969

#### **ESRI**

380 New York Street Redlands, CA 92373 909-793-2853

#### FLATIRONS SURVEYING, INC.

3825 Iris Avenue, Suite 395 Boulder, CO 80301 303-443-7001

#### FRONTIER PRECISION INC

5855 E. Stapleton Dr. North A-140 Denver, CO 80216 720-214-3500

#### **HIXON MFG & SUPPLY CO**

8775 E Orchard Road, Suite 807 Englewood, CO 80111 303694-0012

#### NGS/NOAA

Pamela Fromhertz c/o USGS Core Science Informatics Building 810, MS 306 Denver, CO 80225 303-202-4082

#### NV 5

8000 South Chester Street Suite 200 Centennial, CO 80112 303-220-6400

#### POWER SURVEYING COMPANY INC.

120 W. 84th Avenue Thornton, CO 80260 303-702-1617

#### **PWSI LAND SURVEYORS**

3545 S. Platte River Drive, #M-3 Sheridan, CO 80110 303-904-1345

#### **DIANE SIERRA**

10355 Westmoor Drive Westminster, CO 80021

#### SITEWISE CORPORATION

7000 N Broadway #3-305 Denver, CO 80221 303 459 6531

#### SKLD INFORMATION SERVICES

9540 East Jewell Avenue Suite A Denver, CO 80247 (303) 695-3850

#### TOTAL POSTIONING SOLUTIONS

5385 Quebec Street Commerce City, CO 80022 303853-0311

#### SURV-KAP LLC

P.O. Box 27367 Tucson, AZ 85726 520-622-6011

#### TERRAMETRIX, LLC

4852 S 133rd Street Suite 105 Omaha, NE 68137 402-618-3165

### UNDERGROUND CONSULTING SOLUTIONS

2701 W. Oxford Avenue, Suite 6 Englewood, CO 80110 303-904-7422

#### VECTORS, INC

8811 E Hampden Avenue Ste 110 Denver, CO 80231 303-283-0343

### WESTERN RESEARCH & DEVELOPMENT

634 Suntrail Drive Loveland, CO 80538 307-632-5656

These firms support our organization. Please show them your appreciation with your patronage.



# The Professional Land Surveyors of Colorado, Inc. Now Offers Exclusive UPS Savings to its Membership

One of the many benefits of being a part of the Professional Land Surveyors of Colorado is the ability to leverage our vendor relationships to improve your business. With that in mind, the Association is proud to announce a new relationship with UPS that provides outstanding shipping discounts for our members. Through the UPS Discount Program, you can save up to 28% on international, air and ground shipping.

It is always helpful to save money. By enrolling in the UPS Savings Program, you can save your company money, so I encourage you to enroll in the UPS Savings Program today.

Here is what you can save with UPS:

Save up to 28% on UPS Next Day Air® and UPS Worldwide Express® services Save up to 21% on UPS 2nd Day Air® and UPS Worldwide Expedited® services

For more information on the UPS Savings Program, visit the Professional Land Surveyors of Colorado Web Site at www.plsc.net or call (800) 325-7000 or visit www.savewithups.com/enroll. **Use the PLSC, Inc. promo code WES456 to enroll.** The savings on shipping, which increases the more packages or letters the user sends, will be applied once enrollment is complete.

Thank you for your commitment to Professional Land Surveyors of Colorado and to UPS. We believe that these member benefits combine significant savings with the unmatched capabilities and reliability of UPS.

## Need to get Utilities located?



Don't let these guys scare you..

## **Call UCS for Utility Locating**

We will tell you what they are hiding under those boxes...



Underground Consulting Solutions

- QUALITY -
- DEPENDABLE .
- EXPERIENCED -

<u>We'll get the job done right -</u> <u>the first time</u>





Private and Engineering Utility Locates



SALES - SERVICE - RENTAL

Two Convenient Retail Locations

Survey, Construction, and Engineering INSTRUMENTS AND SUPPLIES

LARGEST GNSS RTK REFERENCE NETWORK IN COLORADO AND WYOMING

LOCAL SUPPORT, TRAINING, AND SERVICE

24/7 Web Store - www.hixonmfg.com

## Join the largest RTK Reference Network in Colorado and Wyoming! Call us today for information on how it will save you time and money.









For a limited time, www.hixonmfg.com is offering FREE UPS Ground shipping! Visit our website today to take advantage. (some restrictions apply)

Find Hixon Mfg. & Supply Co. on many social networking websites.









#### FORT COLLINS

1001 SMITHFIELD DR FORT COLLINS, CO 80524 970.482.0111 800.762.5252 www.hixonmfg.com



#### DENVER

8775 E ORCHARD RD. #807 GREENWOOD VILLAGE, CO 80111 303.694.0012 800.475.3422

